

# DH-PFR4K-D450

450m Security Radar



- · 24/7 all-weather
- · Wide-range detection
- High accuracy
- Target filtering
- · Radar-PTZ linkage
- Front-end PTZ control
- Centralized management
- · Smart tracking
- IP67/IK10
- CE RED



# **System Overview**

This security radar adopts 24 GHZ radar chip for 24/7 all-weather high-accuracy detection in the range of 450 m/90°. It supports radar-PTZ smart tracking, compatible with common Dahua speed domes. With radar detection and intelligent algorithms, ultra-low false alarms and zero missed alarms are achieved around the clock. Multiple PTZ cameras can be linked to one radar, and wide range global arming and detail tracking are realized simultaneously.

The product is widely applied to various perimeter and intrusion arming sites such as farms, prisons, airports, and oilfields to provide users with safer and more valuable security protection solutions.

#### **Functions**

#### **K-band Detection**

Adopt 24 GHz radar chip for detection with long distance, high accuracy, wide range, and 24/7 all weathers to realize ultra-low false alarms and zero missed alarms in armed regions.

#### Radar+PTZ Smart Tracking

Support linkage between radar and common Dahua speed domes. Multiple speed domes can be linked with one radar (link up to 3 speed domes on web manager, and up to 8 on platform). Both radar and cameras can be installed separately.

#### **Multi Level Perimeter Protection**

Support region setting with different alarm priority, external alarm linkage, human and vehicle filtering, and vehicle detection with low and medium speed.

#### **Front-end PTZ Control**

Low delay with radar directly controlling camera tracking. Display radar-PTZ linkage on web manager, and one radar can link with multiple cameras. Video stream acquisition, and map and trajectory display on NVR or platform is also supported.

#### Intelligent Algorithm of Radar

Support human and vehicle recognition.

#### **Centralized Platform Management**

Support configurations and management of multiple radars on the platform. Display radar-PTZ smart tracking on the map.

#### **Protection and Certifications**

Meet IP67 and IK10 protection grade, and CE RED standards.

Technical Specification		Alarm Linkage	Snapshots, radar-PTZ linkage, SD card record, alarm triggering output, electronic map displaying, and
Performance			email sending
Max. Number of Targets	32 Human: 450.0 m (1476.38 ft)	Alarm Event	Radar alarm, no SD card, insufficient SD card storage, SD card error, network disconnection, IP conflict, full disk, and illegal access
Detection Distance	Vehicle: 600.0 m (1968.50 ft)	SD Card	Yes
Detection Angle	Horizontal: 90° Vertical: 13°	Indicator Light	Network connection: Yellow Running status: Red/Green
Max. Detection Speed	80 km/h, continuous trajectory	Davier	Power: Green
Min. Detection Speed	1.8 km/h, continuous trajectory	Power	2010/1/2020 100/1/2020 2 5/2020 1
Distance Accuracy	± 1.5 m (± 4.92 ft)	Power Supply	DC 12V (±30%), AC 24V (±30%), PoE (802.3at)  Basic: 20W
Angle Accuracy	± 1°	Power Consumption	Max.: 24W
Max. Number of Areas	10	Environment	
Modulation Type	FMCW	Operating Temperature	-40°C to +65°C (-40°F to +149°F)
Scan Frequency	8 Hz	Operating Humidity	≤95% (RH)
Operating Frequency	24 GHz	Storage Temperature	-40°C to +80°C (-40°F to +176°F)
Detection Target Type	Human and vehicle	Storage Humidity	≤95% (RH)
Function		Protection Grade	IP67/IK10
Radar+PTZ Smart Tracking	Supported on web manager	ESD	Contact discharge: 6k Air discharge: 8k
Track Mode	Tour, distance priority, and time priority	Surge Protection Grade	Common mode: ± 6kV Differential Mode: ± 2kV
Region Setting	Alarm area, pre-warning area, and shield area	General	Differential Mode. 1 2KV
Target Filtering	Human and vehicle filtering	Product Color	White
Record Mode	Manual record, scheduled record, and alarm record Record priority: Manual>Alarm>Scheduled	Casing	ADC12+PC
Restore to Factory Default	Restore to default settings with one click	Product Dimensions	244.9 mm × 184.9 mm × 61.2 mm
Security	Authorized username and password, MAC address binding, HTTPS encryption, IEEE 802.1x, and network access control	Packaging Dimensions	(9.64" × 7.28" × 2.41") 328.0 mm × 146.0 mm × 278.0 mm (12.90"×5.75" × 10.95")
Positioning	GPS, Glonass	Net Weight	2.0 kg (4.41 lb)
Map Encoding	Yes	Gross Weight	3.2 kg (7.06 lb)
Network		Installation Method	Wall mount, ceiling mount, pole mount
Ethernet	RJ-45 (10Base-T/100Base-TX)	Installation Height	3.0 m to 5.0 m (3.0 m recommended) (9.84 ft to 16.40 ft) (9.84 ft recommended)
Protocol	IPv4/IPv6, HTTP, HTTPS, SSL, TCP/IP, UDP, UPnP, ICMP, IGMP, SNMP, RTSP, RTP, SMTP, NTP, DHCP,	Installation Position	Install separately
	DNS, PPPOE, DDNS, FTP, IP Filter, QoS, Bonjour, and 802.1x	Certification	
Interoperability	ONVIF Profile S&G, CGI		CE: EN 50385; EN 55032; EN 55024; EN 55035; EN 50130-4; ETSI EN 301 489-1; ETSI EN 301 489-3;
User Management	19	Certifications	EN 60950-1 CE RED: EN 300440
Storage	NAS; FTP; micro SD card (256 G)		
Browser	IE: Versions later than IE7 Google: Versions earlier than Chrome45 Firefox: Versions earlier than Firefox46		
Management Software	SmartPSS, DSS		
Port			
Alarm Input	1 channel (support 5V DC potential and 5mA current)		
Alarm Output	5 channels (wet contact; support max 12V DC potential and max 300mA current)		

# Detector Series | DH-PFR4K-D450

Package Information			
Security radar	1		
Waterproof connector for network cable	1		
Wrench	1		
Quick start guide	1		
Quality certificate	1		
Legal and regulatory information	1		
QR code label	1		

Ordering Information				
Туре	Model	Description		
Radar	DH-PFR4K-D450	450m security radar		
	DH-PFB510W	Radar bracket, support wall mount and ceiling mount		
Bracket	DH-PFA150	Pole mount bracket, support vertical or horizontal pole mount		
	DH-PFA151	Corner mount bracket		

#### Accessories

#### Optional:



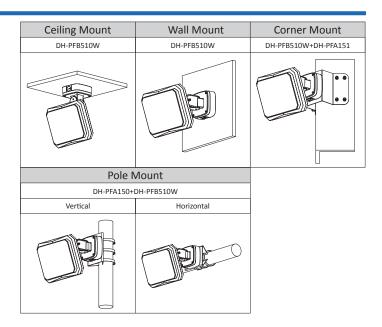




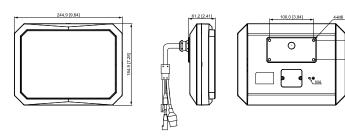
DH-PFA150 Pole mount bracket



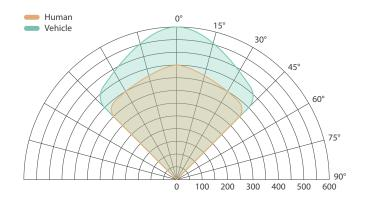
DH-PFA151 Corner mount bracket



## Dimensions (mm[inch])



# **Range Coverage Diagram**



 $\mbox{\ensuremath{*}}$  This diagram is for reference only, the detection distance depends on the actual environment.